NYSERDA's Agricultural Policies and Initiatives for Large-Scale Solar Facilities

> Agriculture Solutions Fair Friday, February 16, 2024




Agenda

New York State's Climate Act 2030 Renewable Energy Goal and NYSERDA's role to achieve it

Overview of the New York State Agricultural Technical Working Group (A-TWG) & the Solar Guidebook

NYSERDA's LSR RESRFP Agricultural Siting Considerations & Smart Solar Siting Scorecard

Progress to New York's 70% Renewable by 2030



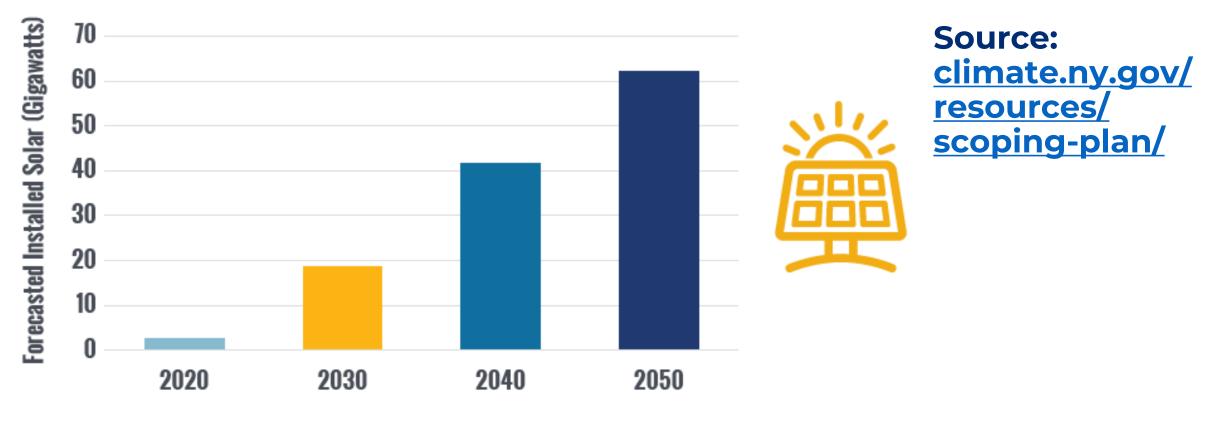
Learn more about renewable energy in New York at <u>nyserda.ny.gov/</u> <u>Impact-Renewable-Energy</u>

Find the latest data on Large-Scale Renewable projects reported by NYSERDA <u>here</u>.

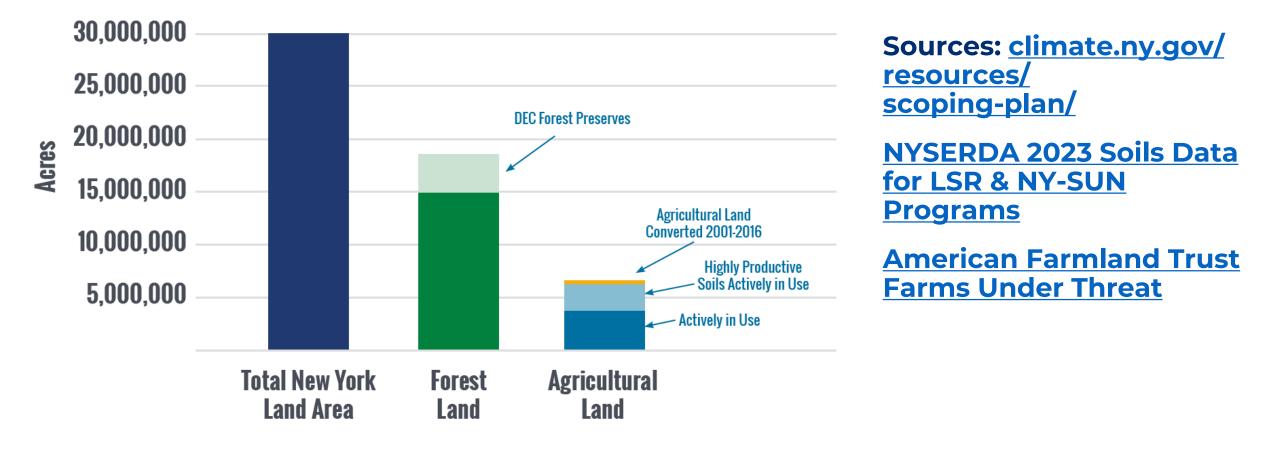
Find the latest data on NY-Sun projects reported by NYSERDA <u>here</u>.

Climate Action Council's Scoping Plan:

Estimated Solar Deployment in New York, 2020–2050

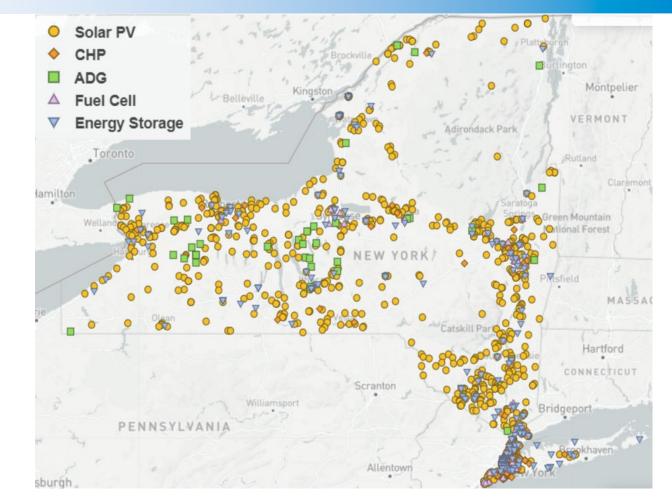


Climate Action Council's Scoping Plan: 2050 Solar Projection Land Use Comparison



NY Sun and Distributed Solar

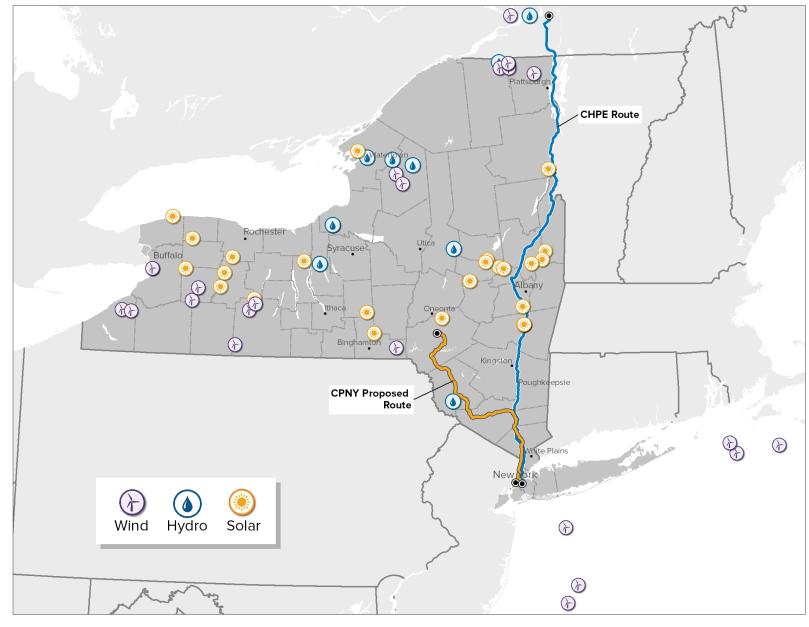
- NY-Sun is the states initiative to advance the scale-up of distributed solar and create a sustainable, selfsufficient solar industry
- NY-Sun is helping New York to install 10,000 megawatts of solar by 2030
- Map reflects nonresidential / small commercial through community solar-sized systems



https://der.nyserda.ny.gov/map/ Map current as of January 26, 2024 6

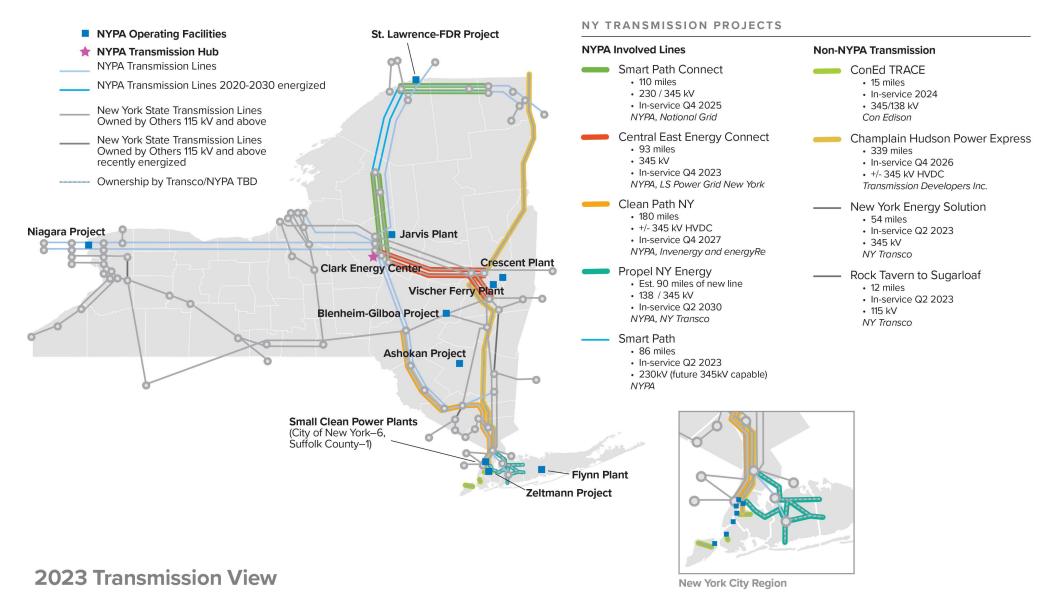
Nation-Leading Renewable Ramp-Up for a Clean Grid

Map of NYSERDA's Active Renewable Energy Standard Large-Scale Renewable Projects



Map current as of January 26, 2024

Growing Transmission Capacity in New York State



Source: https://www.nypa.gov/power/transmission/transmission-overview

Typical Development Timeline for a Utility-Scale Solar Power Plant (250 MW)

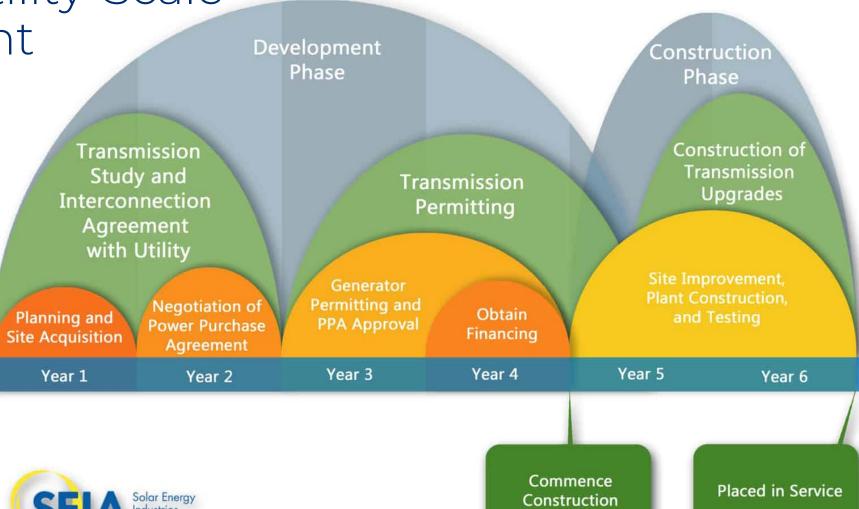
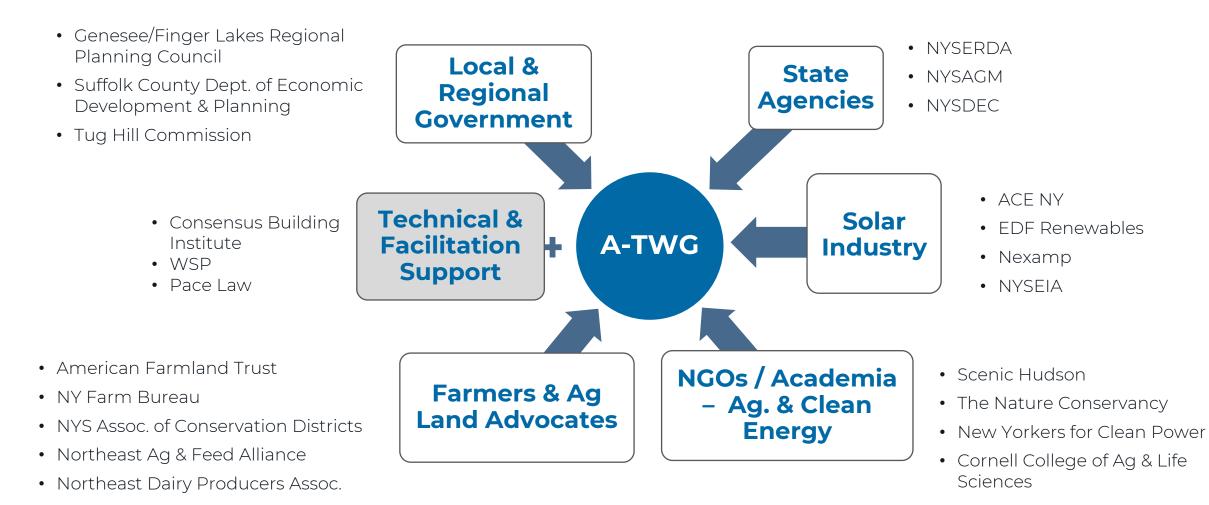


Figure provided courtesy of Solar Energy Industries Association



Agricultural Technical Working Group (A-TWG)



www.nyatwg.com

A-TWG Specialist Committees

Scorecard	 Formed Oct '21; Met 9 times <u>https://www.nyatwg.com/atwg-smart-siting-scorecard-specialist-committee</u> 		
Agrivoltaics	 Formed in Nov '22; Met 8 times <u>https://www.nyatwg.com/agv-specialist-committee</u> <u>Growing Agrivoltaics in New York</u> 		
RAISE	 Formed Jan '24; Initial meeting planned for March '24 <u>https://www.nyatwg.com/raise-specialist-committee</u> RAISE = Regional Agronomic Impact From Solar Energy 		

Solar Guidebook for Local Governments

May 2023

New York Solar Guidebook for Local Governments



Chapter 1 - Solar PV Permitting and Inspecting in NYS

Chapter 2 - Roof Top Access and Ventilation Requirements

Chapter 3 - State Environmental Quality Review (SEQR)

Chapter 4 - NYS's Real Property Tax Law § 487

Chapter 5 - Solar Payment-In-Lieu-of-Taxes Toolkit

Chapter 6 - Using Special Use Permits and Site Plan Regulations

Chapter 7 - Solar Installations in Agricultural Districts

Chapter 8 - Landowner Considerations for Solar Land Leases

Chapter 9 - Decommissioning Solar Panel Systems

Chapter 10 - Model Solar Energy Local Law

> **Chapter 11** – Municipal Solar Procurement Toolkit

Solar Installations on Agricultural Lands

Solar Installations in Agricultural Districts

Navigating the development of solar projects in accordance with local and New York State agricultural policies.

Section Contents

- 1.3 Regulations for on-farm solar 140
- 1.4 Penalties for converting farmland to solar 140

5

Section Contents

45 45 47 50 52
E 4
54
54
55
55
56
56
57
57
57
58
58
58
59
59
59



Summary of LSR's Ag Requirements for Solar Projects Awarded in Agricultural Districts

- 1. NYSAGM <u>Notice of Intent Process</u> which is inspired by Section 305 of the Agricultural Districts Law
- 2. <u>Agricultural Mitigation Payment</u> (if applicable)
- 3. Agricultural Co-Utilization (if applicable)
- 4. NYS Department of Agriculture and Markets' (NYSAGM) <u>Guidelines</u> for Solar Energy Projects - Construction Mitigation for Agricultural Lands*
- 5. <u>Smart Solar Siting Scorecard</u>*

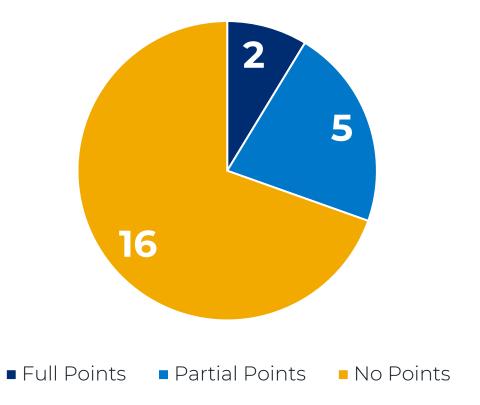
*Required for all solar projects regardless of an Ag District

Scorecard Breakdown of Points by Category

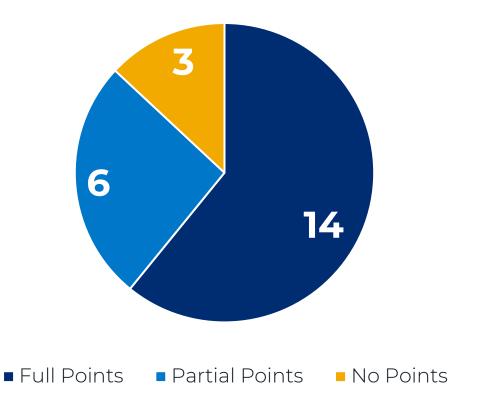
Scorecard Section	Number of	Total					
	Avoidance	Minimization					
Agricultural Protection	50	45	95				
Forested Lands Protection	35	10	35*				
Community Benefits & Collaboration		25	25				
Extra Credit: Innovation		5					
TOTAL POINTS AVAILABLE			160				
*Maximum of 35 points available							

RESRFP22-1 Participant Submitted Scorecards Avoidance Results

Agricultural Avoidance: # of Projects



Forest Avoidance: # of Projects



Smart Solar Siting Scorecard Evolution

RESRFP's Before 2021

Incremental evolution of RFP requirements such as project viability, site character considerations and Permitting Plan Requirements and guidelines, and due diligence conducted to date



- > Excluded from Evaluation Criteria
- > Broad avoidance categories of certain Environmental and
- > Agricultural areas
- > All strategies were optional



- > Included in Evaluation Criteria
- > Focused avoidance of certain Forest and Agricultural lands
- > Strategies are now a mix of mandatory and optional
- > Expanded Categories and Strategies



- > Streamlined the Strategy Lists; adjusted points
- Introduced Table 2 to prorate co-use points based on acres of co-use
- > Created list of resources to support strategy implementation
- > Strengthened Forest Protection section

Table 2: Prorating Points For Multiple Co-Utilization Types


Co-Utilization Type	Acres of FA with Co- Utilization Type ¹	FA Acres	Calculated Percentage Amount		Strategy Points Earned "		Total Points Earned
Pollinators & Ecosystem Services	Acres	Acres	%	x		=	
Livestock and Livestock Products	Acres	Acres	%	x		=	
Crop(s) Production	Acres	Acres	%				Points will be assigned by NYSERDA ^{III}

Note: NYSERDA will add any points earned for Crop(s) Production to the TOTAL.

- I Acres of Facility Area (FA) with Co-Utilization should align with the Bid Facility site plan submitted in accordance with the RESRFP23-1 Site Control minimum threshold requirement, Section 4.3.7.
- II Include points earned from Subtotal for each Co-utilization Subsection above.
- III NYSERDA will evaluate the current land use categories (e.g., NLCD categories Cultivated Crops and Pasture/Hay Land, MSGs 1-4) in the FA and the Crop Production plan and scale for each Bid and then assign points. Projects that commit to more extensive crop production Co-Utilization relative to the current acres of crop production will receive greater points for the crop production Co-Utilization strategy. Points will also be relative to percentage of other Bid Submissions % of Crop Production being proposed.

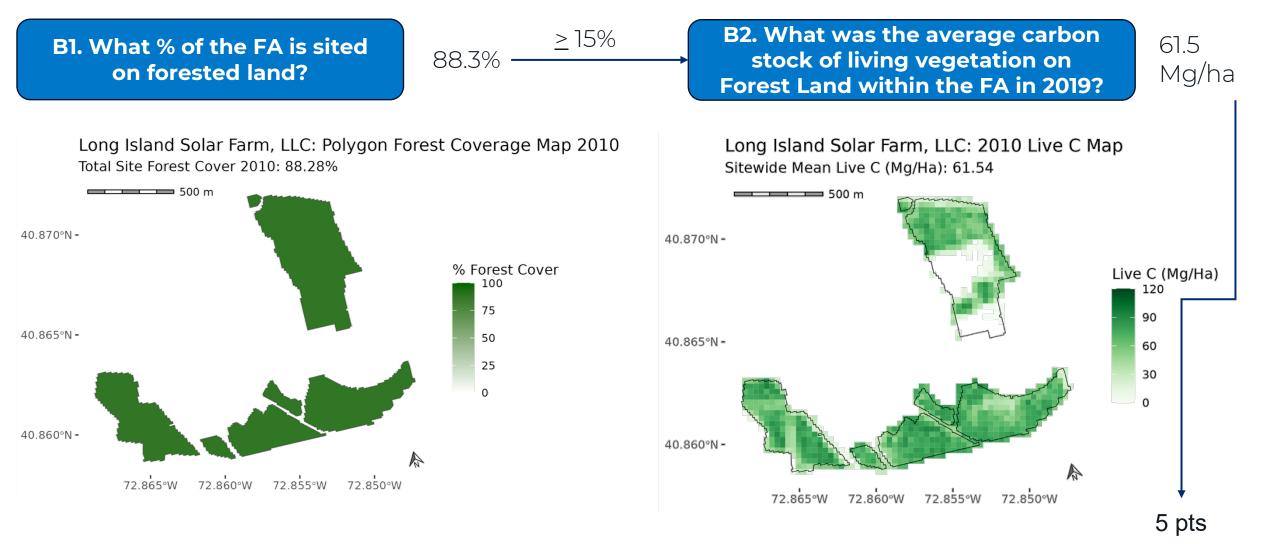
RESRFP23-1 Exhibit 3 to Appendix 2. Smart Solar Siting Scorecard Resources

	Webpages or Blog Posts	Journal Articles or Studies	Best Manageme or Guidance D		Decision-Making Tools, Software, or Forms	Case Studies or Project Examples		
ID#	Resource Type	Resour	ce		Resource Description/	/Overview		
		<u>The 5 Cs of Agrivoltaic Su</u> <u>United States: Lessons Fr</u> <u>Research Study</u>		Agrivoltaic project success determinants and topic considerations. Provides information on site assessments and vegetation management plans. <u>See tables</u> 2, 3, 4, 5, 6				
	10unal 2	McCall, et al; Vegetation and Maintenance Implica Ground Covers at Utility- (March 28, 2023)	tions of Different	<u>See sections</u> : 2.4. Literature 4.1. Cost Diffe	M cost for vegetation manageme Review—Vegetative O&M Costs, rences in O&M by Ground Cover; Activity Costs by Ground Cover	; ;		
28	ŢţŢ	Xerces Society, Pollinator Installation Planning Forr Habitat Management Log	n; Pollinator	management. following form Management <u>See sections</u> : <i>Site assessment</i>	Log. nt: pages 1-5 anagement plan: pages 5-6			

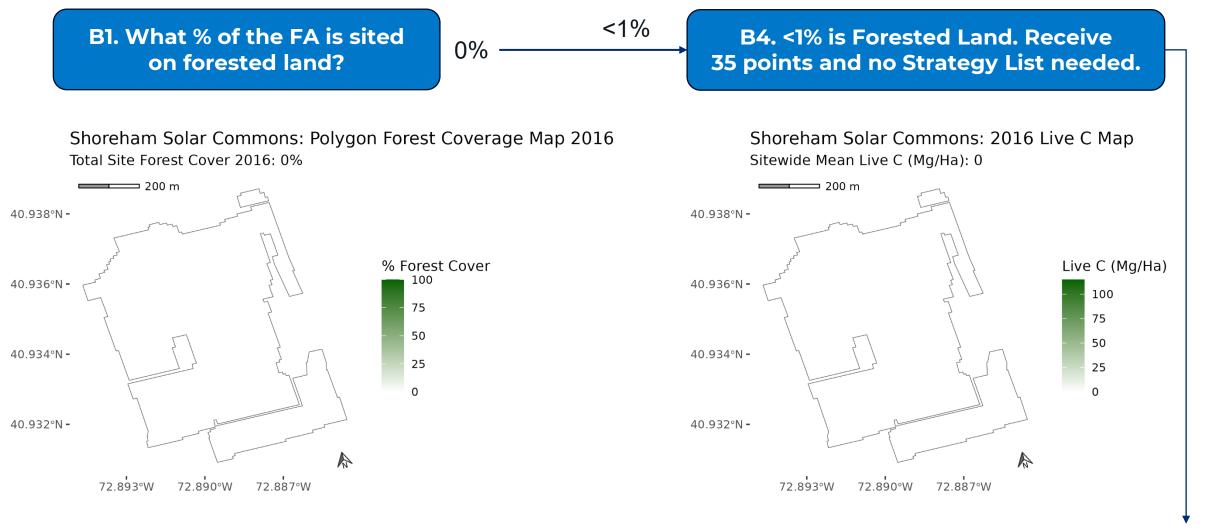




2023 New York Forest Carbon Assessment Summary Report



Project	Year	Forest Coverage (%)	Growing Forest (%)	Live C (Mg/ha)	Biomass Growth Rate (Mg/ha/year)	Points
Long Island Solar Farm, LLC	2010	88.3	74.2	61.5	1.6	5
Shoreham Solar Commons	2016	0	0	0	0	35



Project	Year	Forest Coverage (%)	Growing Forest (%)	Live C (Mg/ha)	Biomass Growth Rate (Mg/ha/year)	Points
Long Island Solar Farm, LLC	2010	88.3	74.2	61.5	1.6	5
Shoreham Solar Commons	2016	0	0	0	0	35

2023 Scorecard Resources

Associated RESRFP23-1 Request for Proposals Documents

Appendix 2. RESRFP23-1 Smart Solar Siting Scorecard

- >Appendix 2. Exhibit 1. Smart Solar Siting Scorecard Workbook <u>link</u>
- >Appendix 2. Exhibit 2. Scorecard Acronyms and Definitions <u>link</u>
- >Appendix 2. Exhibit 3. Scorecard Resources <u>link</u>

Attachment A. RESRFP23-1 Standard Form Agreement and Exhibits

> Exhibit E. NYS Dept. of Agriculture and Markets Guidelines for Solar Energy Projects: Construction Mitigation for Agricultural Lands - <u>link</u>

NYS Agricultural Technical Working Group Resources: https://www.nyatwg.com/resources

Thank You!

Contact Info

Jeremy Wyble Senior Project Manager – Large Scale Renewables Jeremy.Wyble@nyserda.ny.gov 518.862.1090 ext. 3516

